

they could decide who would be the two MPs for the where the Town Corporation and Mayor met, and where during the reign of George III. The upper chamber was It was built in 1763 to replace a plain market house,

The Town Hall

1764, being named after George III. Sir Robert Holmes in 1669. It became the George Inn in of the Isle of Wight. It is thought to have been built by years and before that was the home of two Governors This has been the main hotel in Yarmouth for over 250 The George Hotel

area and created the mill pond. The tidal mill was built in the Mill is today. This sealed off the sea from the Thorley this experiment ended, an embankment was built where island with a drawbridge to the outer town gate. When the eastern end of Yarmouth, and so the town became an In 1662, for security reasons, a cut through was made at The Mill

wooden pier in England. A pier master's office was added entirely of wood, at 609 feet it is the longest completely passengers brought by ferry from the mainland. Built The pier was built in 1876 as a landing point for the foot

of monasteries at Quarr and Beaulieu. Guns were placed two sides. The stone was sourced from the destruction edge of the Solent and River Yar with a moat on the other and again in 1543. The square structure was built at the following two invasions by the French, firstly in 1377 Yarmouth Castle was commissioned by Henry VIII

nature reserve managed by Hampshire and Isle of Wight is now a scheduled ancient monument and a national three seasonal ponds caused by bomb craters. The site battery during the Second World War have created over the guns. Attempts by the Germans to bomb the supervision and rough concrete air defences constructed minefield were laid across the Solent under Royal Mavy In 1940 an anti-submarine boom and controlled

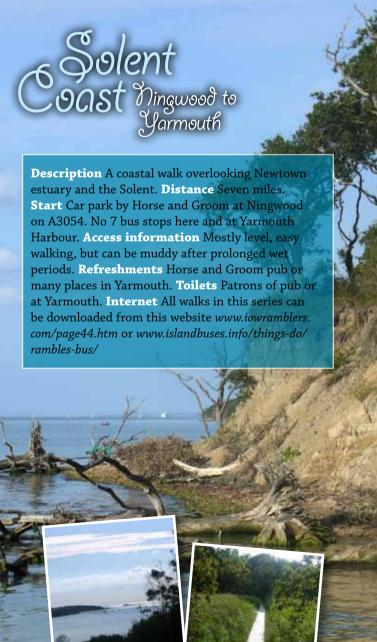
would detect a magnetic current as the submarine passed consisted of a submerged cable on the seabed, which laid across the channel for submarine detection. This searchlight positions nearby and an indicator loop and a battery observation post. The battery also had the ammunition to be raised to the gun emplacements, stores and magazines complete with electric lifts for provide accommodation and shelter, underground shell 6-inch mark VII breach-loading guns, basic huts to necessary, destruction. The battery consisted of two

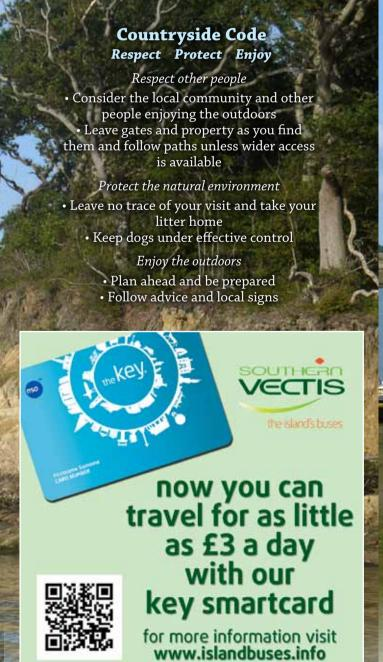
an 'examination anchorage' for the western Solent. Built between 1937-8, Bouldnor Battery was part of

homesteads that had been occupied. and over time vacant plots were incorporated into those First World War. The take-up was not particularly strong who wished to start a new life on returning from the Lloyd George's Land Fit For Heroes scheme – for veterans In 1919, land around Cranmore was set aside – under

archaeological site, and a beautiful salt marsh nature the area is a significant and undisturbed medieval of 68 people returned two MPs to Westminster. Today before being disenfranchised in 1832, its population French attack and the deprivations of the plague. Just Newtown (as it became known) did not recover from a Bishops of Winchester. Unlike its neighbour Newport, This was one of several 'new towns' established by the towards the 13th century settlement of Francheville. suddenly open up across the silted-up medieval harbour Emerging onto the shores of Newtown Creek, views Newtown Creek


ot boompriss 12000





SOUTHER VECTIS

ramblers

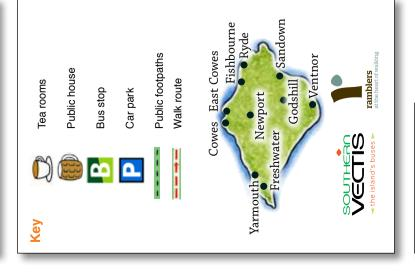


A linear walk beside enchanted wooded creeks beloved of yachtsmen

in summer, and a bird watcher's paradise in winter.



🚹 facebook.com/southernvectis talk2us@southernvectis.com facebook.com/Ramblersiow witter.com/southernvectis 0871 200 22 33 calls from landlines cost 10p per minute www.iowramblers.com www.islandbuses.info 01983 523831 Information Lost property Bus times Email Web





Scan this code with your smar phone to access the Southern Vectis timetable applicable to this walk.

be following the blue coastal path signs from now on to Horse and Groom car park. Follow the left hand side of the field cross three stiles and a footbridge. Turn right and then left, go over another stile into woodland and another stile. Follow the way-marked grass path right turn left. You are now on the coastal path and you will to follow a creek to the next stile. Follow this path to follow the meandering path to track S27 where you Route Take the sign posted S9 footpath beside the Yarmouth 2

1932).

past Creek farm and through a steel gate until you reach posted to Hampstead. Proceed straight along this track break to enjoy the views, back track a short distance to reach a field. Walk up the left side of the field to reach Follow this path and board walks skirting the creek to Continue along the Coastal Path track ignoring a left rejoin the coastal path sign posted S3 on your right. a jetty overlooking Newtown Bay (3). After taking a turn at Pigeon Coo farm to reach a right turn sign

then close to the shoreline until you need to turn inland car park with views across the Solent. Follow the coastal 8 along a track to join the Yarmouth Road. Turn right to follow the verge of the A3054 9 until you reach a emplacement (7). Follow the path across a boardwalk Green to join the end of Yarmouth High Street. Walk area. The path opens up with sea views on your right path 10 along the promenade and across Yarmouth Then take a footpath on your left through a wooded on your left you will see the remains of a WW2 gun through the town to the bus stop next to the ferry and the Bouldnor nature reserve on your left. Also and woodland and then over a bank to reach the shingle hedgerow you will find a Celtic Cross stone memorial to two young men who drowned off Hampstead Ledge in After the board walk the path passes between a field shore line 4. (Along the shore line set back in the

